

Proposed Mandatory Site Improvements

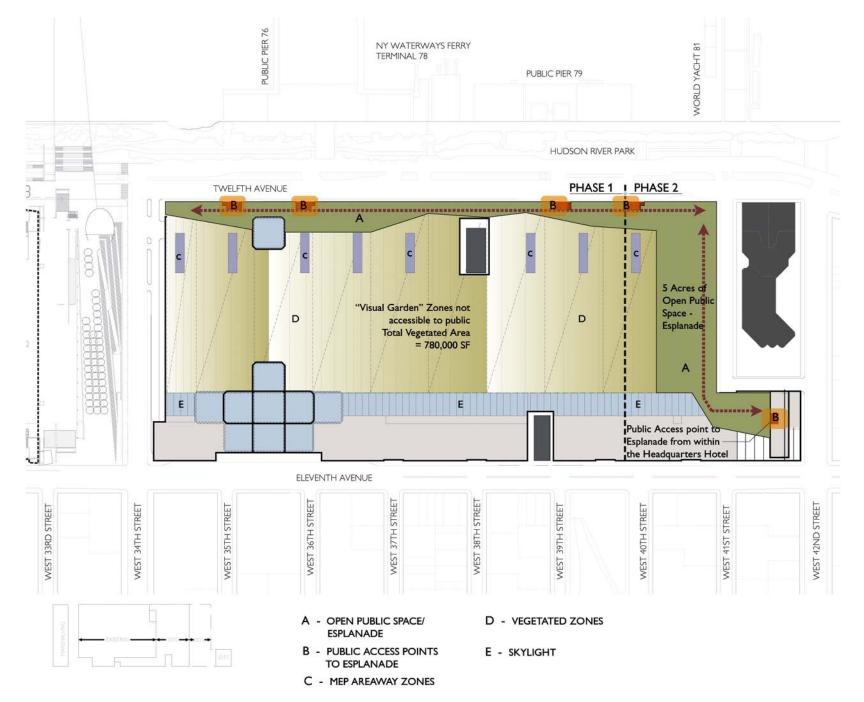


7.5 FAR - 19th Street & Seventh Avenue

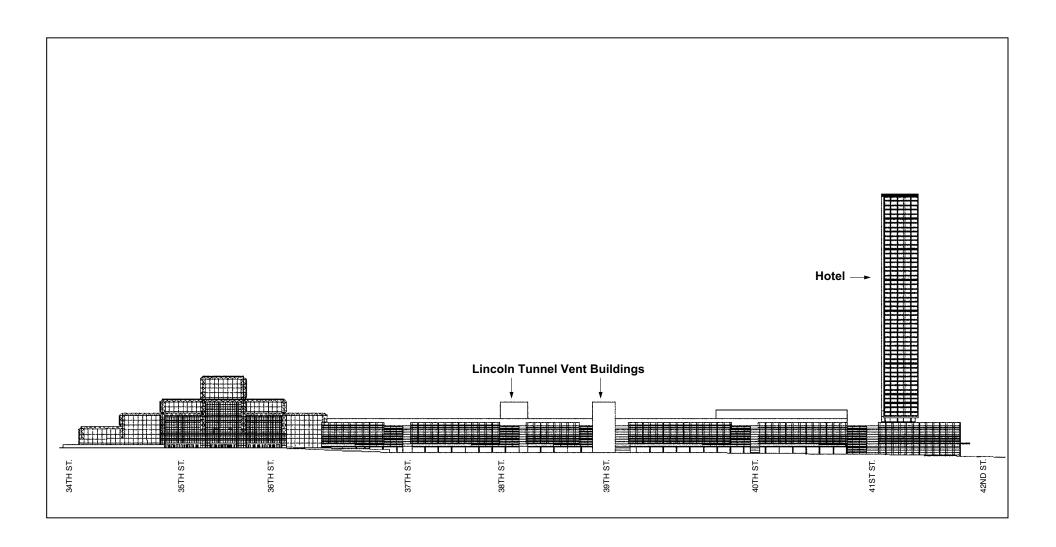


6.02 FAR - 37th Street & Ninth Avenue

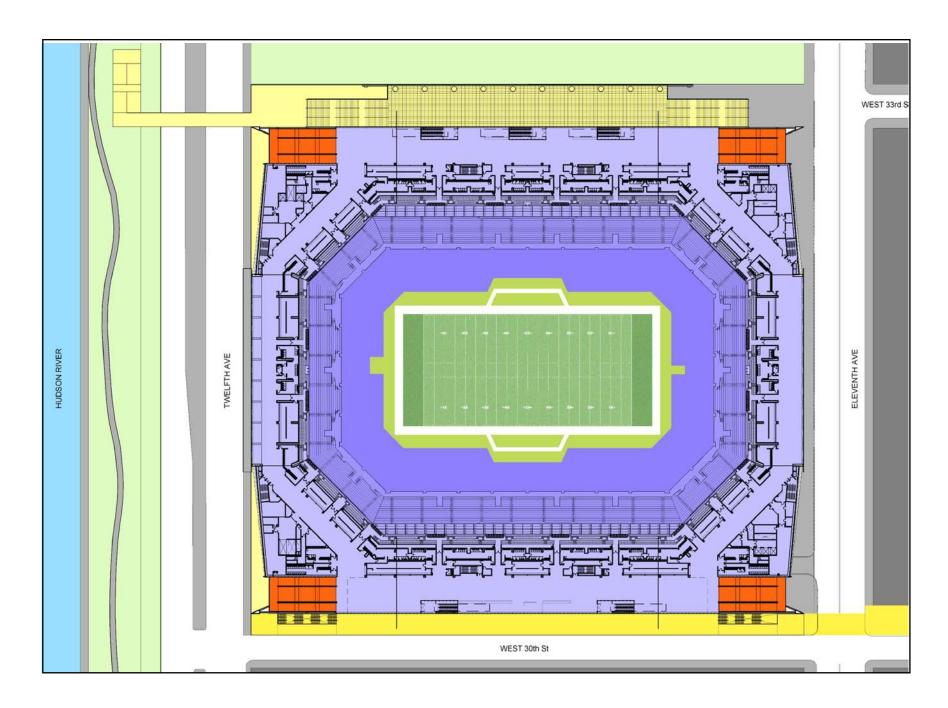
Hell's Kitchen (Subdistrict F): Comparable Building Types



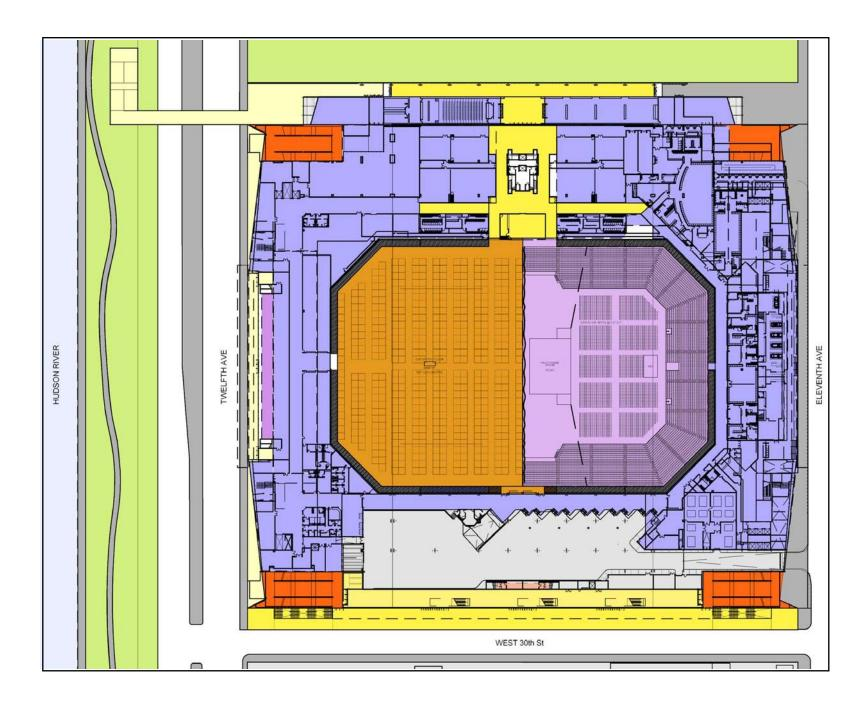
Convention Center: Rooftop Open Space



Expanded Convention Center East Elevation



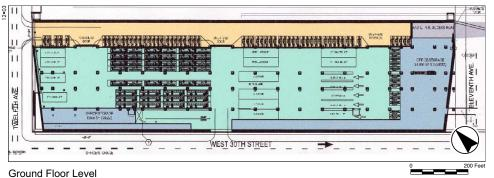
Multi-Use Facility: Stadium Mode

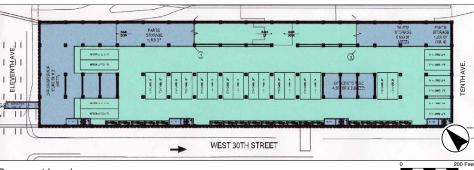


Multi-Use Facility Site Plan (Non Stadium Mode)



Multi-Use Facility Looking Southwest





Basement Level Elevation -5

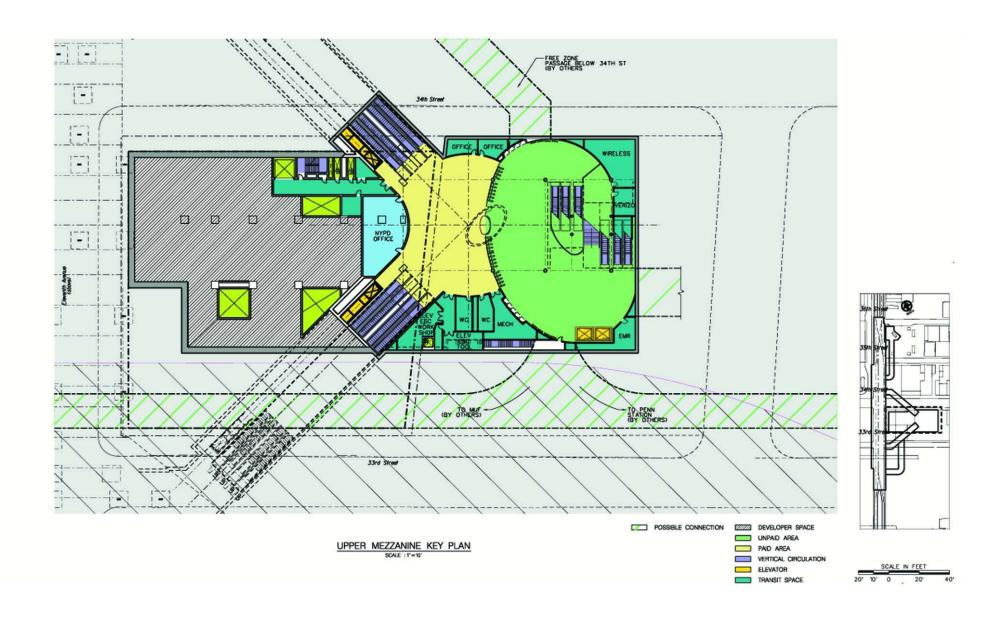
Elevation +8



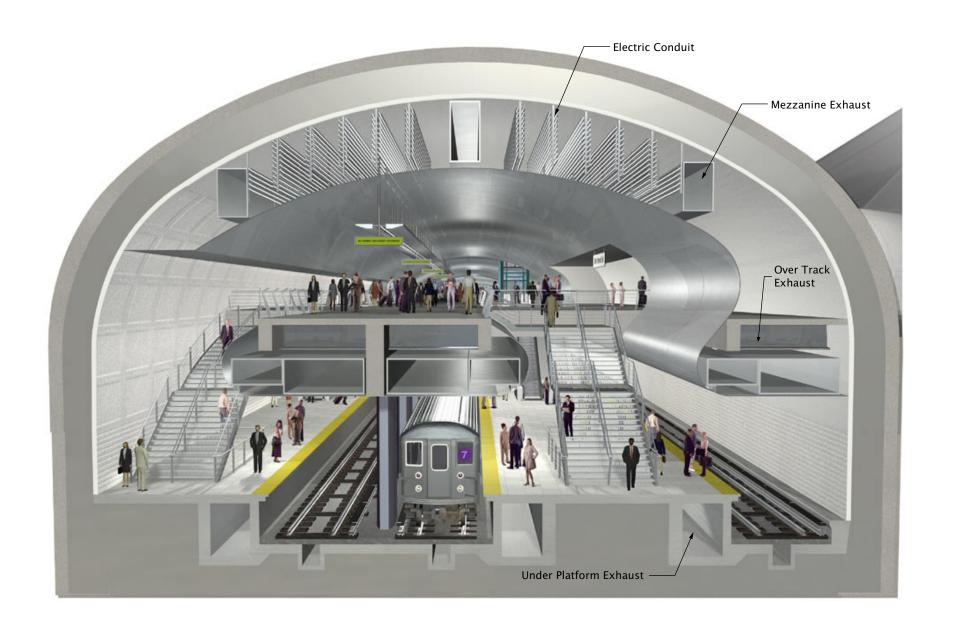
Lower Basement Level Elevation -25



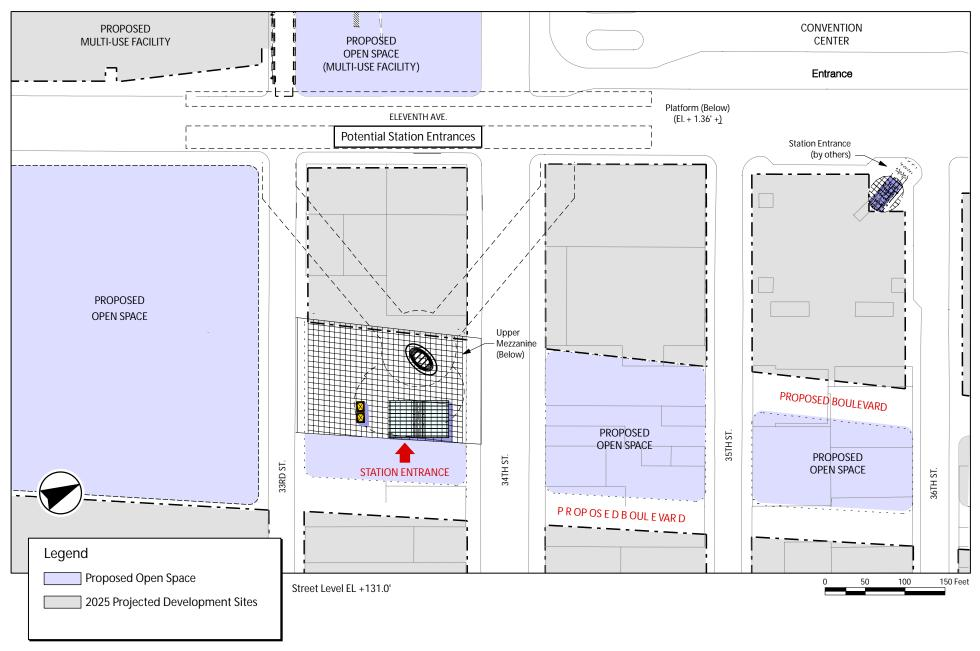
Quill Bus Depot Site Plan



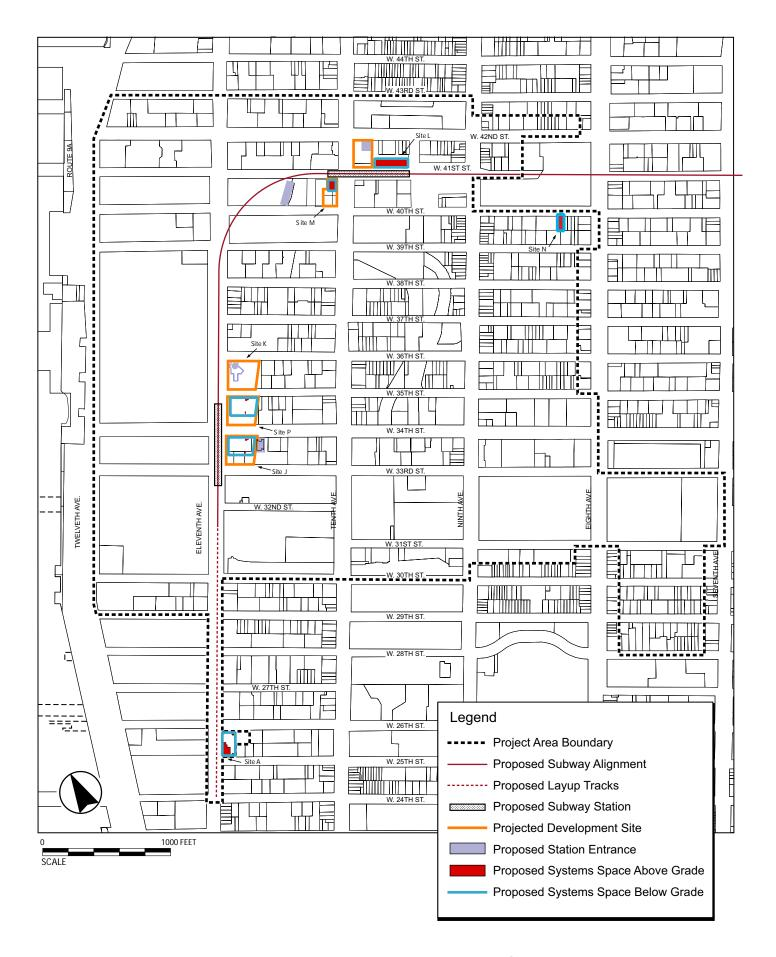
Terminal Station: Upper Mezzanine



Terminal Station: Cavern Section



Terminal Station: Street Level EntrancesFigure 11-40



Proposed Subway Ancillary Facilities



Concept of Midblock Park and Boulevard System, facing North



View of Proposed Midblock Park and Boulevard System, facing South



View of Proposed Pedestrian Bridge at West 42nd Street, facing South



2025 Projected Development Sites and Open Space with Relocation of Madison Square Garden



1585 Broadway: Morgan Stanley Building

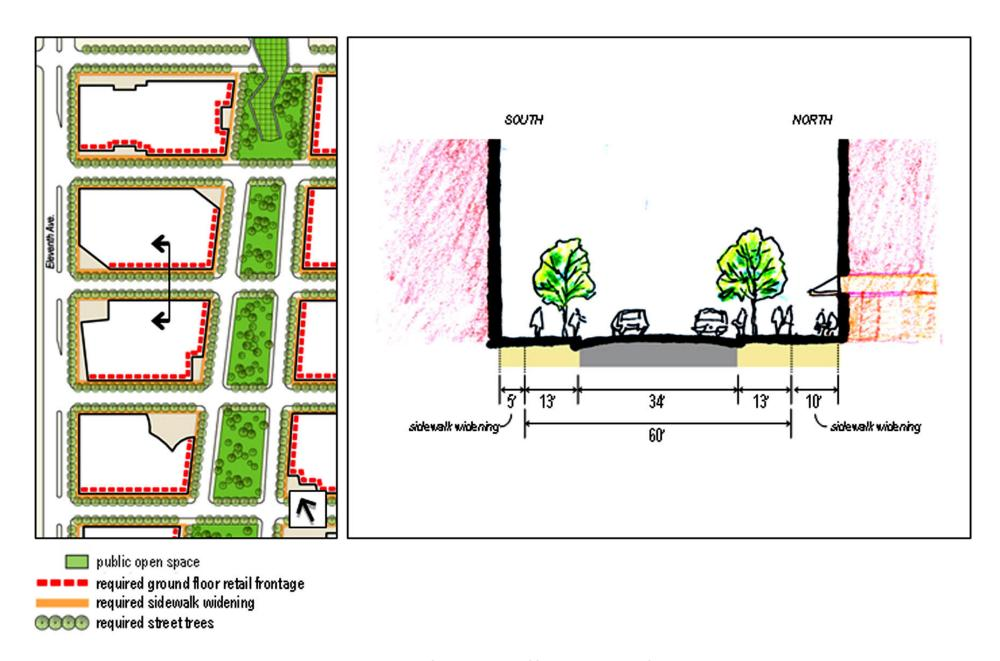


3 Times Square: Reuters Building

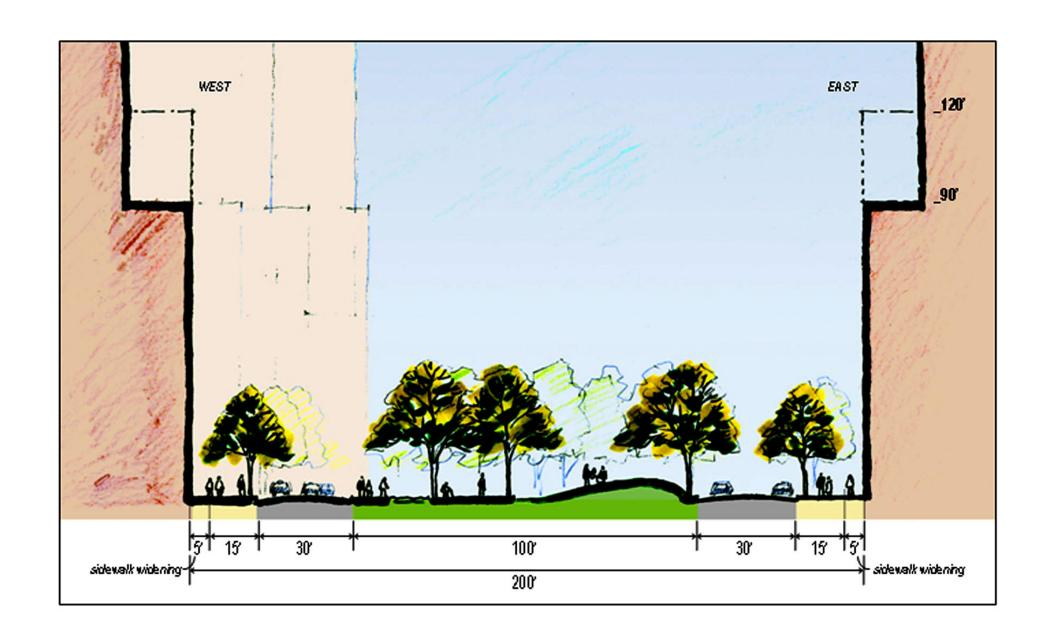


383 Madison Avenue

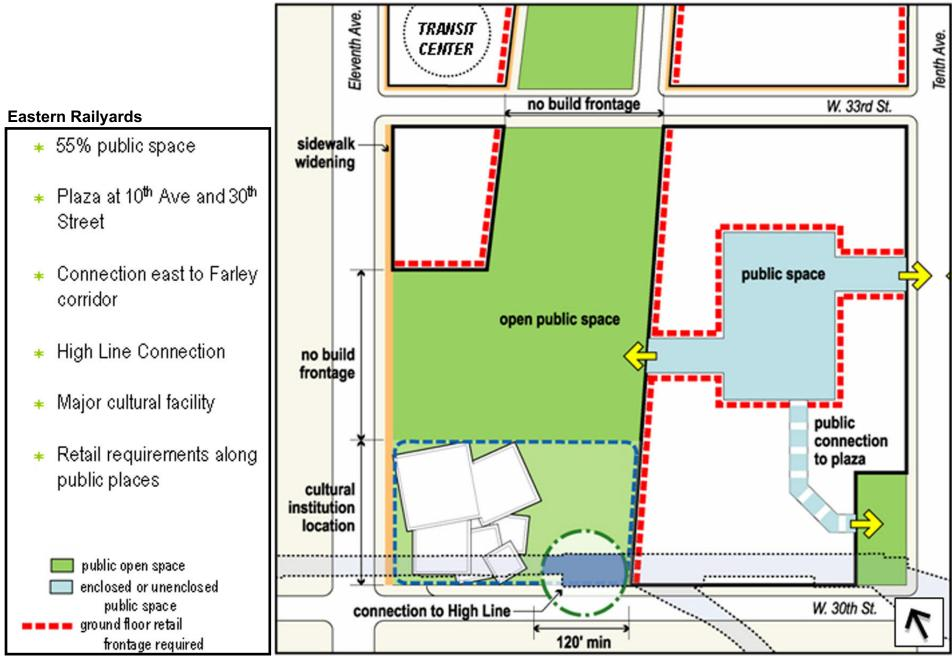
Large Scale Plan (Subdistrict A): Comparable Building Types



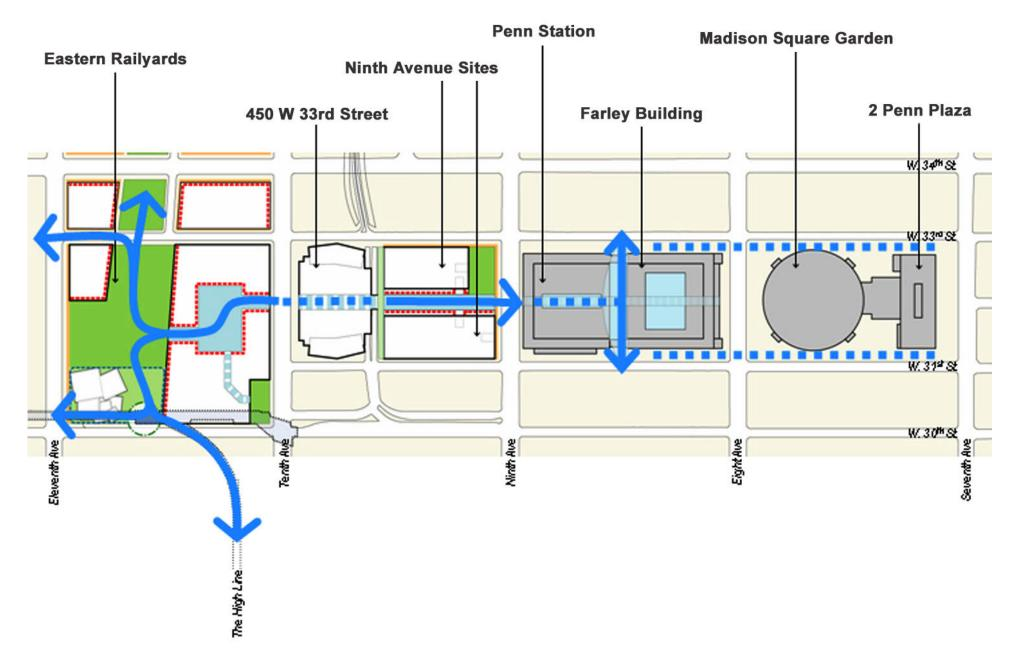
Large Scale Plan (Subdistrict A): Proposed Mandatory Improvements



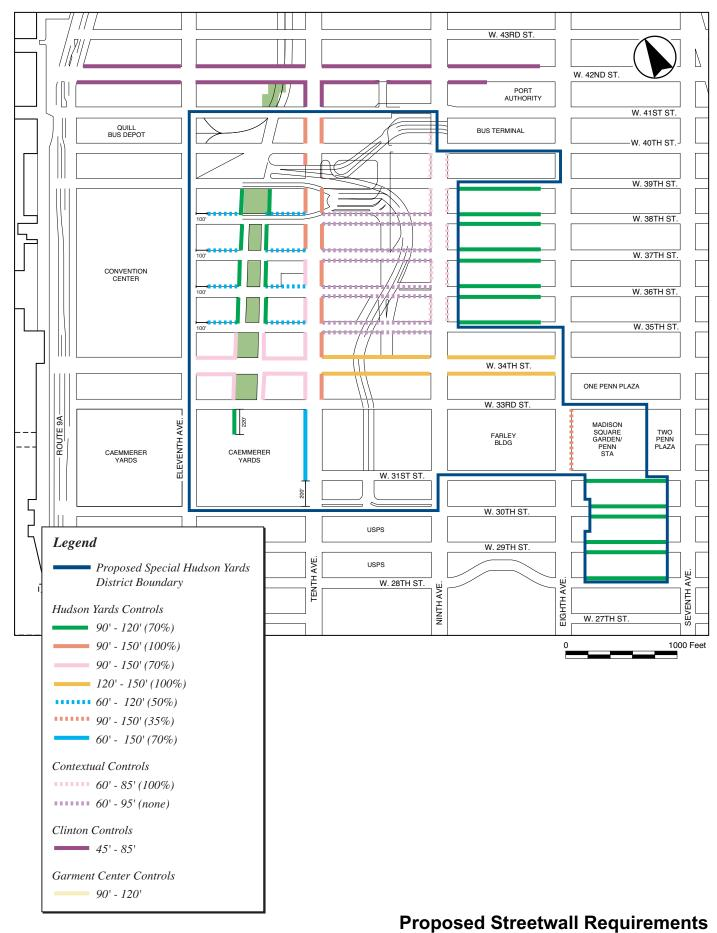
Large Scale Plan (Subdistrict A): Midblock Park and Boulevard System Section, facing North



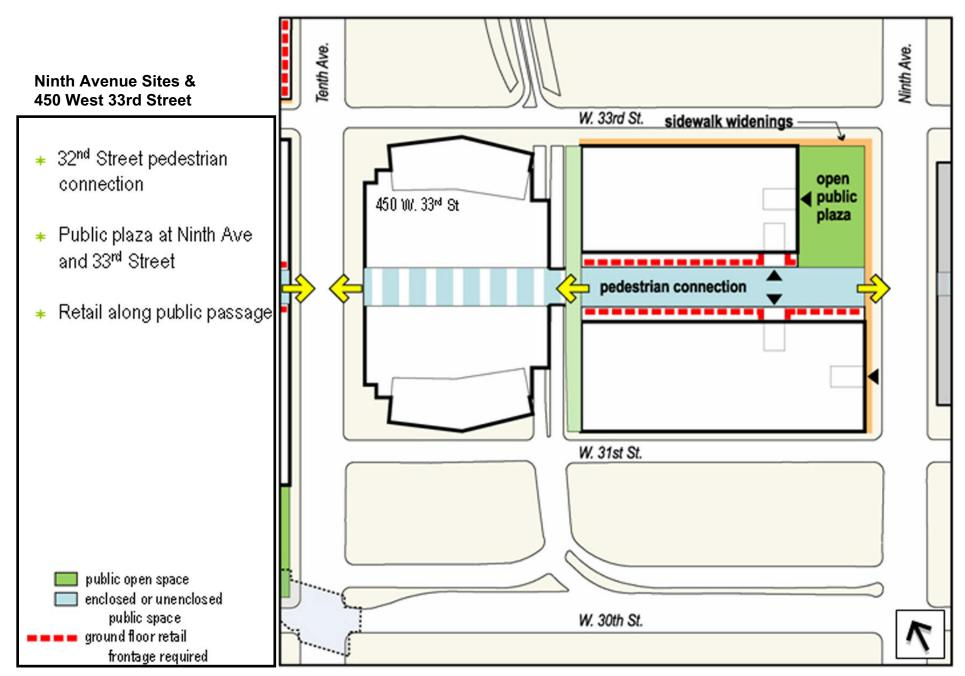
Large Scale Plan (Subdistrict A): Proposed Pedestrian Connections



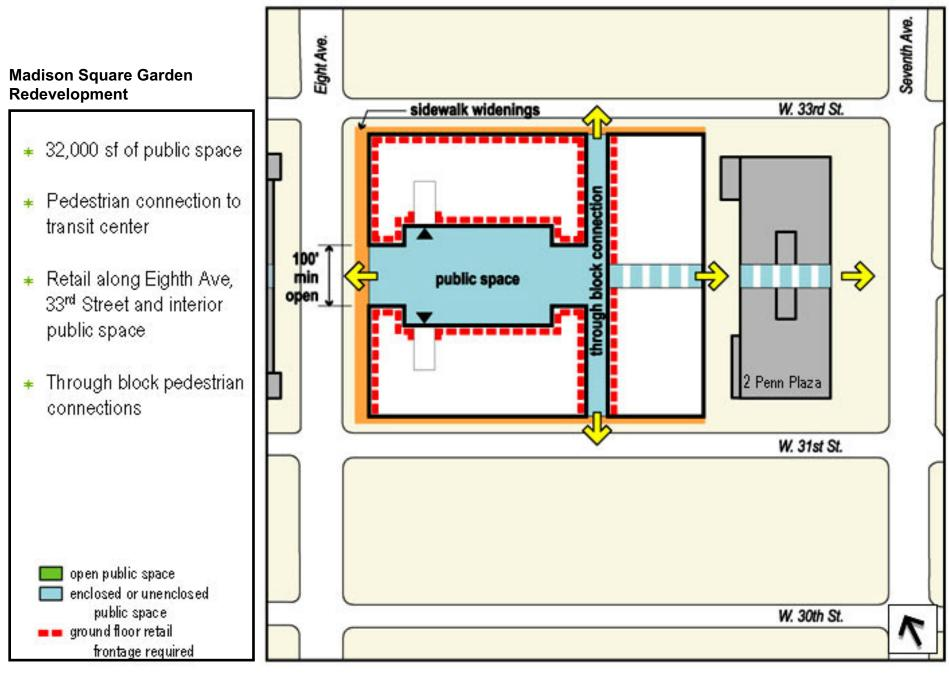
Proposed Pedestrian Connections



Source: New York City Department of City Planning



Farley Corridor (Subdistrict B): Proposed Pedestrian Connections



Farley Corridor (Subdistrict B): Proposed Pedestrian Connection



34th Street Corridor (Subdistrict C): Proposed Mandatory Improvements





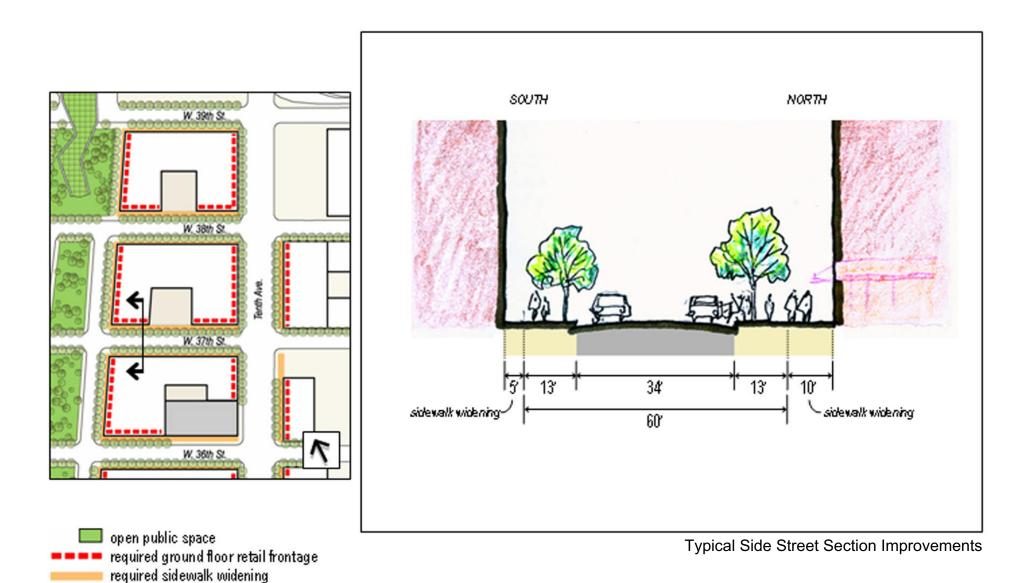


Beekman Tower

101 West End Avenue

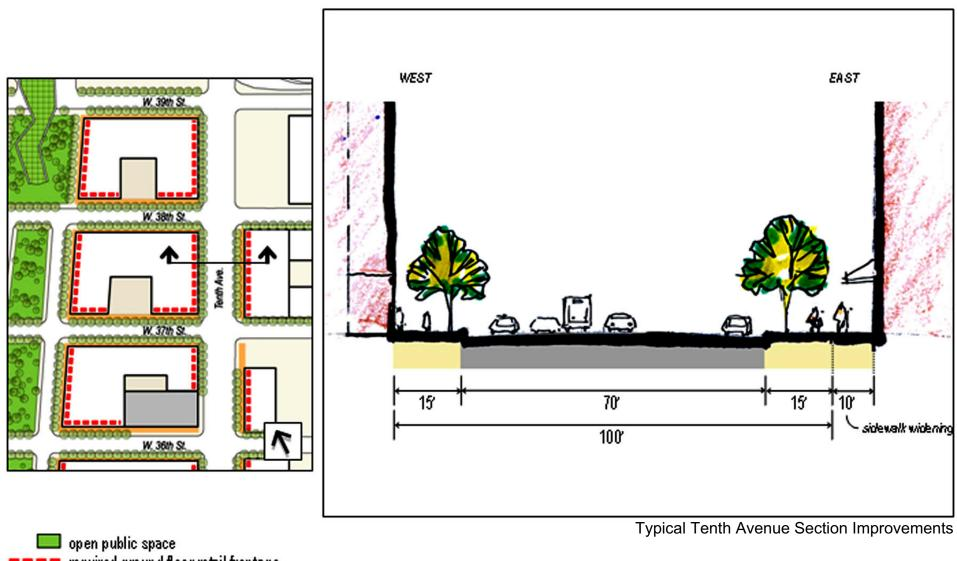
Tribeca Pointe

Tenth Avenue Corridor (Subdistrict D): Comparable Building Types
Figure 11-55 Source: NYCDCP



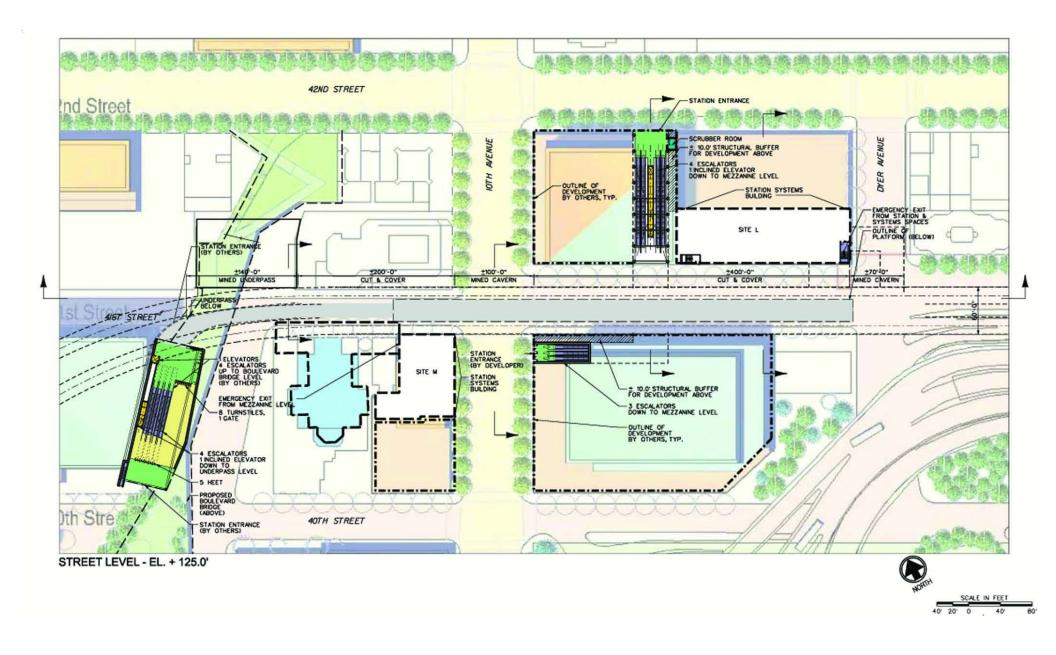
Tenth Avenue Corridor (Subdistrict D): Mandatory Side Street Improvements

occor required street trees



open public space
required ground floor retail frontage
required sidewalk widening
required street trees

Tenth Avenue Corridor (Subdistrict D): Mandatory Tenth Avenue Improvements



Intermediate Subway Station at West 41st Street and Tenth Avenue